
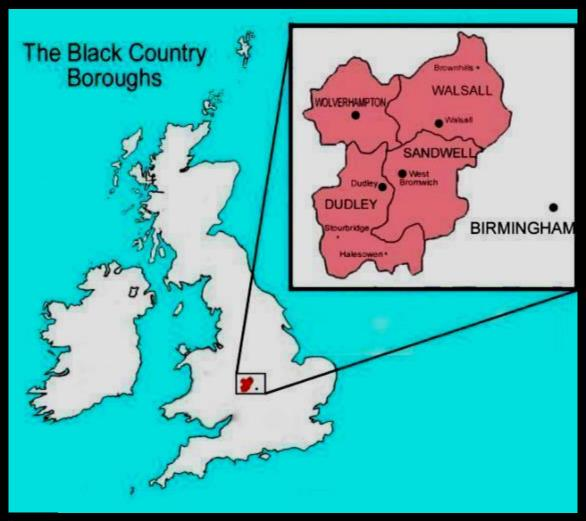
# The Black Country UNESCO Global Geopark Project







## Where is 'The Black Country'







### The Black Country Today

- 256 km<sup>2</sup>
- Strongly urban setting
- 1.1 million people
- 200 communities
- Early contour canals (170km)
   opened up the coalfield
- Industrial powerhouse
- Loss of industry/purpose/ identity
- Increasing redevelopment of historic industrial sites
- Pressure on greenspaces and greenbelt
- Sustainable change?

#### **Black Country**

UNESCO Global Geopark Project







### A Future for the Black Country


- Black Country Study 2008
- Recognised economic decline and outward migration
- Poorer quality of the environment
- Lack of opportunities
- Future environmental and economic challenges
- Large scale vision, courage and imagination
- Recognised strength of visitor economy
- Developed with an understanding unique character
- Strengthen pride and create/ reinforce identity
- Create a Black Country UNESCO Global Geopark?





#### **UNESCO**

- U United
- N Nations
- E Educational
- S Scientific
- C Cultural
- O Organization







#### **UNESCO - Founding Principles**

#### 'Building peace in the minds of men and women'

- In 1945, UNESCO was created in order to respond to the firm belief of nations, forged by two world wars in less than a generation, that political and economic agreements are not enough to build a lasting peace.
- Peace must be established on the basis of humanity's moral and intellectual solidarity.
- Fundamental in this process is: mobilizing for education: so that every child, boy or girl, has access to quality education as a fundamental human right and as a prerequisite for human development





### **UNESCO – Global Geoparks**

- A world class network of exceptional large territories that link together to tell the story of the Earth - the story of us all
- They are special geological places where like minded people
  of all nations have forged a global community that
  collaborates, celebrates and freely promotes all geoparks
  across the world.
- Their special heritage has a fundamental role to play in the sensitive development of an area and the well-being of its local people
- The UNESCO brand is a statement of quality that helps with this and raises the profile of the areas





## **Geoparks Potted History**

- Began 2000 geoconservation/geotourism
- Bottom up approach, grass roots of local areas
- 4 Geoparks in Europe
- Grew quickly became global network 2008
- UNESCO formally adopted it in 2015
- Now 140 in 37 countries
- 2018 emphasis on UNESCO SDG's
- 'celebrating Earth heritage, supporting local communities'





## What defines them and what are they for?

- Defined territory with exceptional geological heritage
- Associated important biological /cultural /industrial heritage etc
- Linked geosites telling a landscape scale story
- Strong protection/integration of the heritage
- Promotion and wise use of its heritage to
  - Support local businesses/visitor economy
  - Support education & skills development
  - Engage & Support local communities
- Seek opportunities for partnership working and international projects













- Have a management body having legal existence recognized under national legislation.
- Be capable of speaking for the whole territory and be capable of protecting and wisely using the special heritage
- Promote sustainable local economic development
- Promote awareness of geo-environmental issues facing the world today
- Provide true international collaboration it is crucial that a UNESCO Global Geopark has visibility
- A UNESCO Global Geopark is about connecting local people to their land and cooperating with other UNESCO Global Geoparks through face-to-face networking.





## Why 'Geo'parks?

- Geology underpins everything else
- It's fun brings people together
- Its exciting/inspiring
- Its creative/visionary
- Its useful Provides a strong basis for generic problem solving
- Its important Considers factors that effect everyone
- Its dynamic and evolving







#### **UNESCO – Global Geoparks**

Use unique geoheritage to create identity and help local

people and specialist skils development,

- Raising public awareness of geoscience
- Diversify interpretation and promotion
- Support education and upskilling
- Integrate sustainable development
- Bring things together/ critical mass
- Build a large Geotourism destination
- Support local businesses
- Opportunities for International collaboration
- Strengthen local pride







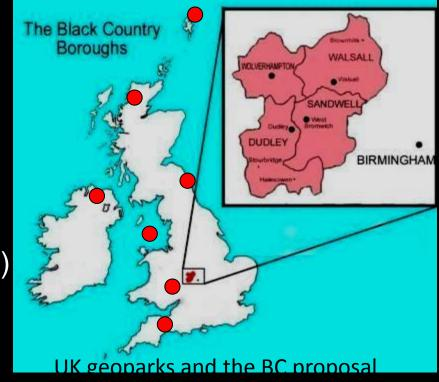


#### The UK UNESCO Global Geoparks

 Places with people who will care for, manage and make the most of geoheritage for education, local economy and

wellbeing


- Shetland
- North West Highlands
- North Peninnes
- Marble Arch Caves
- Geomon (Anglesey)
- Fforest Fawr (Brecon Beacons)
- English Riviera (Torbay)
- The Black Country







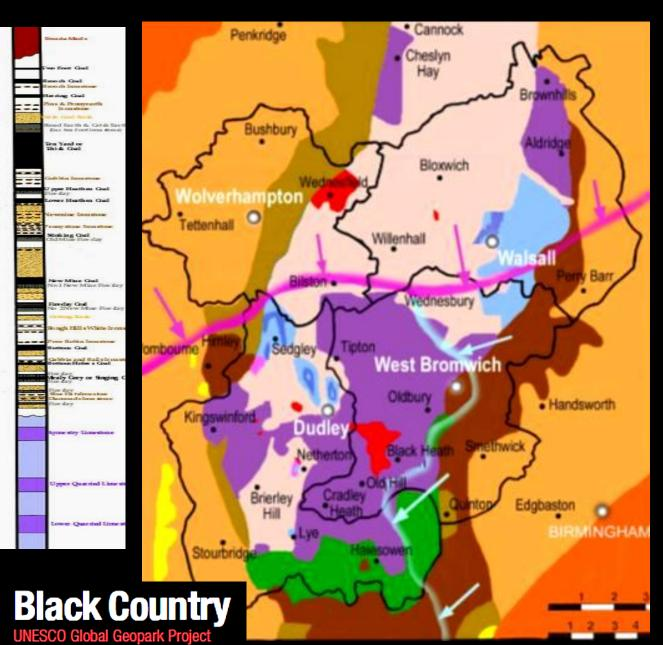
## The Black Country's Geoheritage







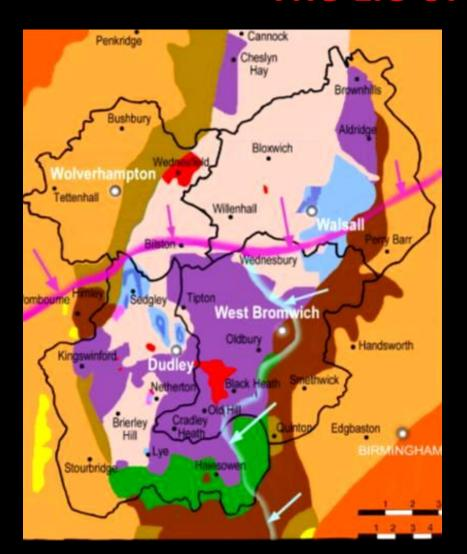
#### **Mineral Wealth**

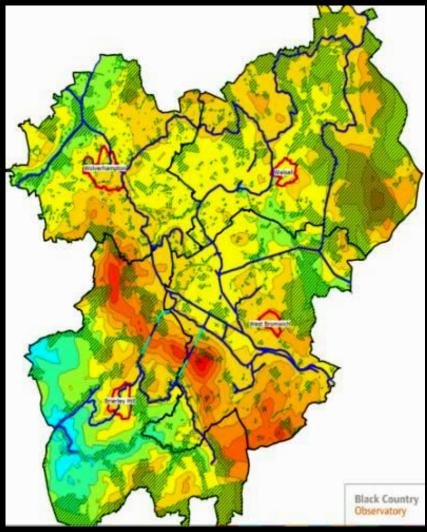






### The Lie of the Land










## **Examples**


















### **Barrow Hill & Tansey Green Claypit**



#### Pensnett gets new service



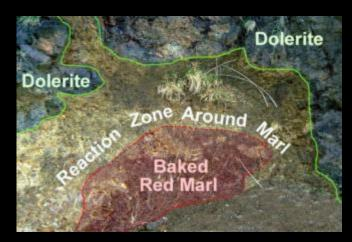
Pensnett residents have launched a brand new service to ensure that their neighbours can make

direct contact with their Tenants and Residents Association and raise any issues and concerns they may have about the area.

The Pensnett Area Tenants and Residents Association have recently re-branded themselves to show that Barrows Hill lies on top of an extinct volcano.





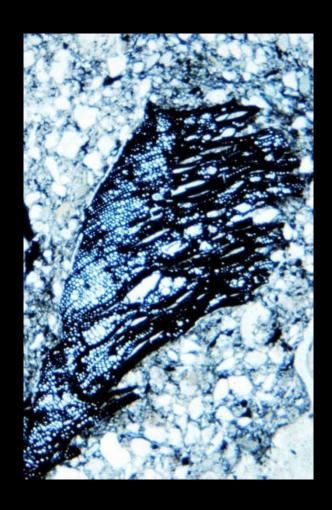








### **Exceptional Preservation**



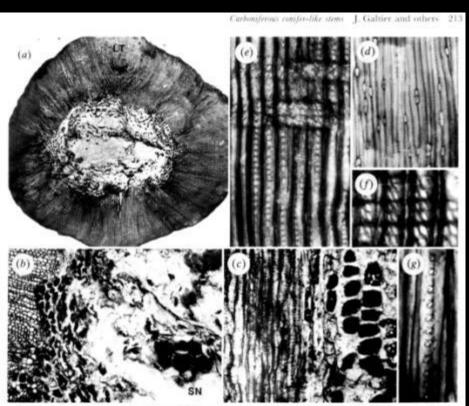


Figure 3. Anatomical characters of the conflex-like stems. a. Transverse section of decordinated twig showing the parenchymatous pith and cylinder of wood with one leaf trace  $\|\mathbf{LT}\|$  magnification  $\times 15$ . |b| Transverse section of the secondary sylem on left, and the pith with one secretory of "selector" near  $\mathbf{SN} = 8.62$ . |c| Longitudinal radial section through the inner secondary sylem on left, primary sylem with scalariform tracheds and parenchymatous pith  $|\times|124$ . |d| Longitudinal tangential section of the secondary sylem showing small rays  $|\times|100$ . |c| Longitudinal radial section through the secondary sylem showing trached pitting and rays  $|\times|100$ . |c| As |c|, detail of any cross field pitting  $|\times|100$ . |c| As |c|, detail of one trached with unvertate pitting  $|\times|100$ .





## Palaeontology & Lagerstatte

















## Palaeontology & Lagerstatte Silurian

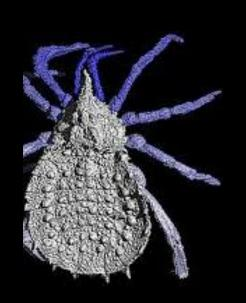








## Palaeontology & Lagerstatte Carboniferous















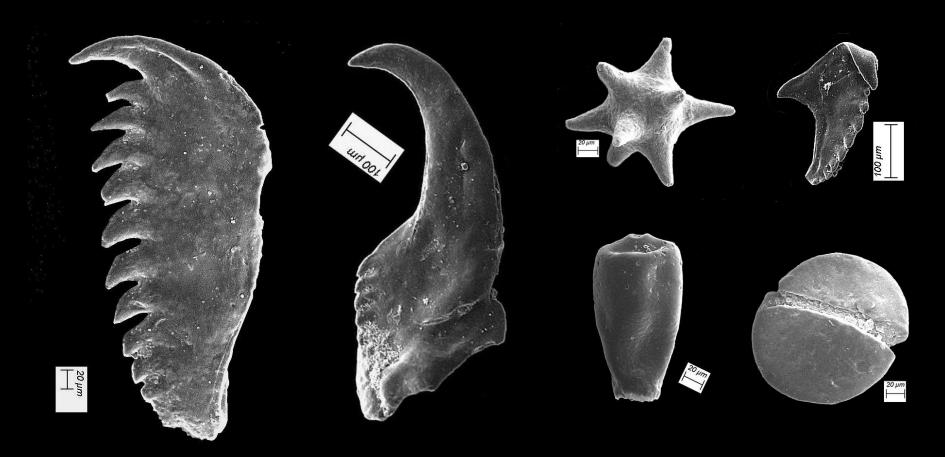
## Palaeontological History

- 1839 Key fossil evidence for the Wenlock Epoch in Murchison's 'Silurian System' defining the Silurian Period (65% of fossils described and used are from Dudley
- >600 MWL Formation macrofossils, 186 type location and 63 found nowhere else
- Microfossils still to be systematically studied





## Micropalaeontology







#### **Geological Assets of the Black Country**

- UK's first Palaeozoic geological NNR
- **16** SSSIs
- 235 sites of importance for nature conservation of which
   68 are geological
- 471 sites of local importance for nature conservation
- 3 museum collections



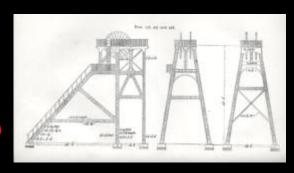


## **Mining Heritage**





## Mining Heritage















## From the darkness of the mines to a landscape of shadow and flame

- Enormous, easily accessible mineral wealth
- Freedom to experiment
- Industry 'erupted' across the landscape when coal first became useful for iron smelting.
- 1665 10,000 iron works in 5 mile radius of Dudley Castle
- Strong skilled communities emerged
- United by hard work and shared experiences








### The Spirit of the Black Country

- The world's first true geological map - 1665
- World's first working mines pumping engine
- Birthplace of **Abraham Darby**
- First recording Seismograph









Mettallum Martis:

#### IRON

MADE WITH

Pit-coale. Sea-coale,

And with the same Fuell to Melt and Fine Imperfect Mettals, and Refine perfect Mettals.

LONDON, Printed by T. M. for the Authour.

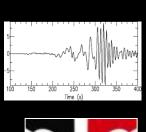
AAA North

Time not permitting me to give you a Larger Mapp, conclude, etc.

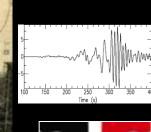
- Two firsters out of which issueth Water, as het as that at Sixth.
- The way from Himley to Dudley, and from Dud-
- C. Dudley Castle.
- O Cules ten yurds thick. Ison-stone four yards thick.
- Coles two yards thick.

The Scale for Cole, and Stone per yard. HILLILLI

By the white insermost Circle, you may conce the Scale under to be over in Diameter, a mile and a







#### The Price of Progress

- Original rural landscape swept away creating a 'Country Black By Day & Red By Night'
- 'The country is very desolate everywhere. There are coals about and the grass is quite blasted and black."—. "The men, women, children, country and houses are all black," she added, "but I cannot by any description give an idea of its strange and extraordinary appearance."



### Black Country



#### The Fall

- The world's first industrial conurbation
- Land of experimentation & invention
- Proud communities of manufacture
- Strong Identity
- Incredible skill set.
- Catastrophic decline of industries
- Dereliction & degradation of Env. Quality
- Terrible loss of confidence, belief and self esteem
- Loss of identity
- Outward migration of talent and wealth









## **Geosite 13 – Galton Valley**









# 'Traditional Industries of the Black Country'







# 'Traditional Industries of the Black Country'









# 'Traditional Industries of the Black Country'







### **Built Heritage**

- 26 scheduled monuments
- >200 listed buildings
- World's oldest canal tunnel
- World's first working mines pumping engine
- Birthplace of Abraham Darby
- World class glass industry and connections (Crystal palace, Lighthouses)











### **Scientific Innovations & Discoveries**







## **Expressing** Heritage



The Dudley area was covered with a shallow Silurian Sea

427.8m yrs ago As proven by the famous fossils found, over 600 types including the TRILOBITE and CRINOID





Black Country
UNESCO Global Geopark Project



## **New Geoart**











### The Spirit of Mordor

- Inspiration of artists
  - Butler Bayliss
  - Turner
- Inspiration of authors
  - Tolkein
  - Dickens
- Inspiration of film makers
  - James Whale
    - Frankenstein
    - The Invisible Man
- Inspiration of musicians
  - Rock music
    - Led Zepplin
    - Slade
    - ELO
- Local dialect, traditional ale and indian cuisine

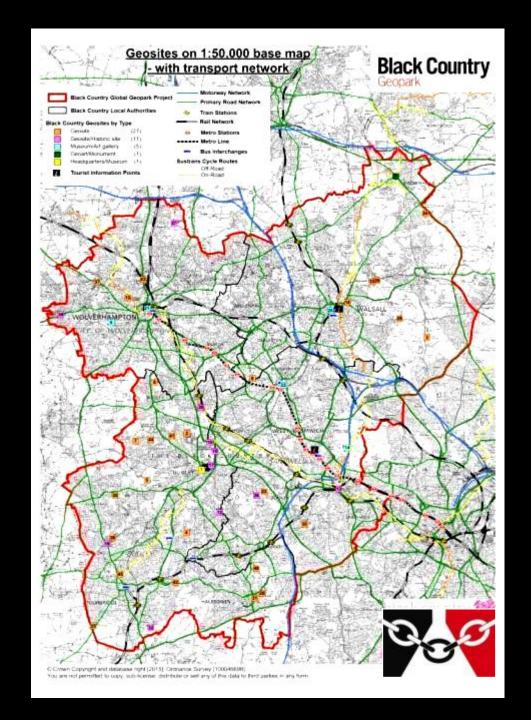






### Geosites

- 45 selected Geosites
- Mixture of special ;-
  - Geology
  - Biology
  - Cultural
  - combination
- Accessible
- managed
- Facilities on site
- Interpretation



## **Geopark New Headquarters**







# **Geopark New Headquarters**









### **Geosite 1 headquarters and Town centre**











# Geosite 10 - Dudley Canal and Tunnel Trust

















## The Portal – Dudley Canal and Tunnel

**Trust opening by the Princess Royal March 2016** 





# Novel Sustainable Infrastructure




# Novel Sustainable Infrastructure Developments



# Promotion - New Draft booklets and Leaflets

#### Black Country


THE BLACK COUNTRY'S UNIQUE LANDSCAPES AT A GLANCE



The geology of Wren's Nest National Nature Reserve



Black Country Geopark Geosife No 2





# The Geopark Project – web presence & Social media

- Website visit us at <u>www.blackcountrygeopark.</u>
   org.uk
  - Based on research
  - Tourism focused
  - Image driven
  - Simple messages
  - Key information to support a visit





### **Application Submitted - Nov 2015**

#### **The Black Country**

Global Geopark Project



Supporting Information – Action Plan 2019

The Association of Black Country Authorit November 2015

#### The Black Country

Global Geopark Project



European & Global Geopark Network
Application Dossier

The Association of Black Country Authorities November 2015

#### The Black Country

Global Geopark Project





porting Information – Marketing and Communications Plan

e Association of Black Country Authorities November 2015





# UNESCO Evaluation Mission visited June 2016








# UNESCO GGN COUNCIL DECISION – September 2019



### 'The road goes ever on and on.....'



Thanks for listening